Lake Michigan Water Trail





Marcy Hamilton
Senior Planner

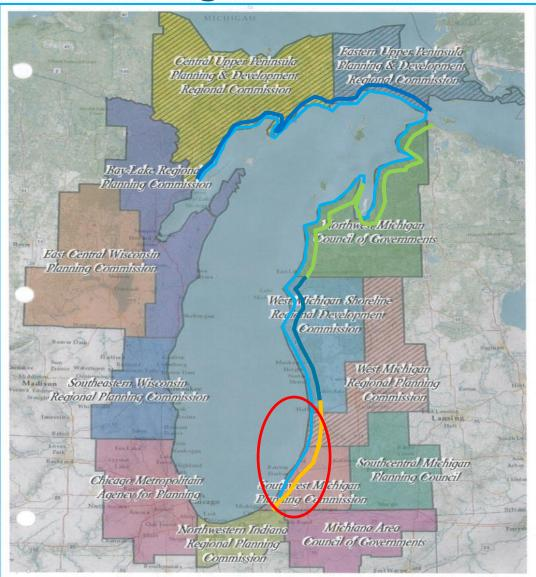
Southwest Michigan Planning Commission

Common Goals, Coordinated Roles

- 4 states
- 1600 Miles of Lake Michigan shoreline and Connecting Rivers
- Public Access/Bathrooms (every 5 miles)
- Camping (every 10 miles)
- Visitor Amenities (hotels, B&Bs, restaurants, etc.)
- Attractions (large cities, small harbors, quaint towns, museums, parks, natural areas, lighthouses)



Lake Michigan Water Trail



Regional Planning Councils:

- West MI Shoreline Regional Development Commission
- Northwest MI Council of Governments
- Eastern UP Planning & Development Regional Commission
- Southwest MI Planning Commission

PLANNING

- Lake Michigan Water Trail Plan
 - Inventory Existing Access Sites
 - Analyze Gaps
 - access site and bathrooms every5 miles
 - camping every 10 miles
 - accessible access sites
 - Recommendations for enhancement/acquisition
 - Accessibility, Bathrooms, Slopes/Erosion, Boat Storage
 - GOAL Designation as a National Water Trail



TRAIL

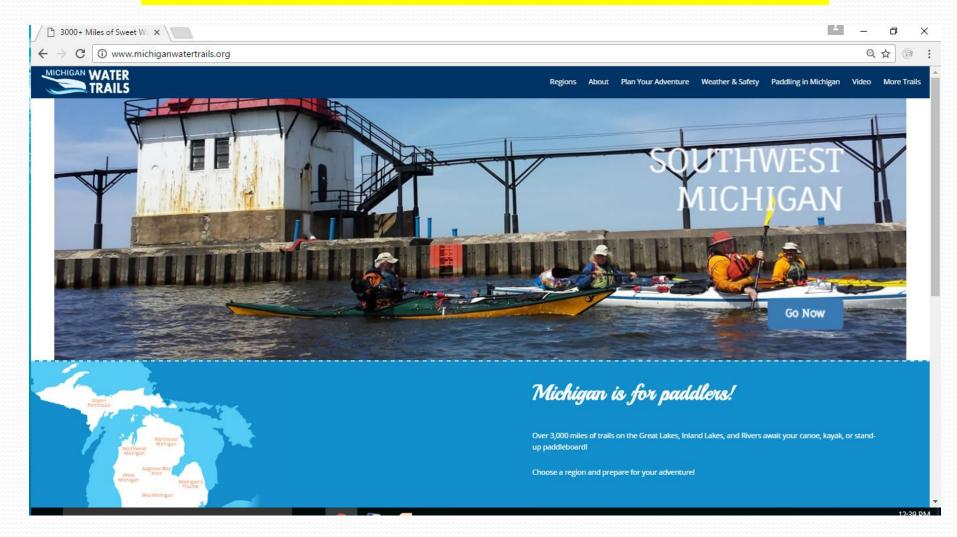
Southwest Michigan Lake Michigan Water Trail

- Michigan/Indiana state line to Holland
- Spectacular sand dunes largest collection of freshwater dunes in world
- historic lighthouses
- quaint beach towns eat, shop, play
 - New Buffalo, Bridgman, St. Joseph South Haven, Saugatuck/Douglas, Holland





www.michiganwatertrails.org



Michigan's Great Lakes Water Trails

Location Name:

Access Site Record Form

Use this form to record an access site in the field.

Consistent and Comprehensive Information For Each Site

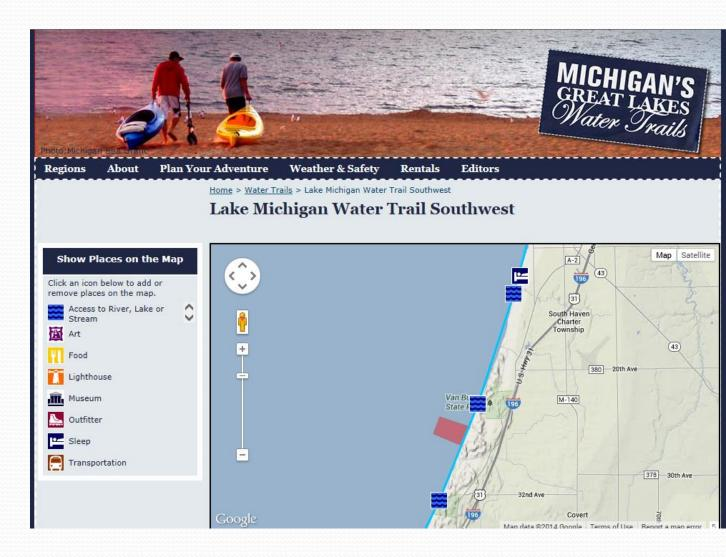
- website (user)
- -recommendations for the plan

hing else

Address or Community:				
Latitude:	Longitude:			
Miles from Last Access:	Miles from Start:			
Site Ownership: (City, county, state, etc)				
Location Contact (person):				
Location Phone:		Environmental & Conservation Concerns		
Location Email:		(e.g., shoreline	e erosion, phragmites)	
Location Website:				
Location Amenities (add notes if applicable):				
☐ ADA Accessible				
☐ Boat Storageracksecured rack with lock				
☐ Feeparkingentrance/launch Amount?				
☐ Campingrustic (area for tents and restrooms	s)improved (electric, running water, sho			
☐ Lighting		Potential Improvements		
☐ Parkingparking lotdead end/road endon-street on road shoulder				
☐ Picnic Area				
□ Power				
☐ Restroomspitflush				
☐ Shelter (not overnight use)				
□ Potable Water				
□ WiFi				
		Your Name:		
Boat Access Type (if Water Access): Developed Carry		Date & Time:		
Length/Ease: more than 50 yardsless than 50 yards Notes on significant encumbrances (hills, sand, vegetation, rocks) from parking area to launch area:		Your Contact:	Phone:	
			Email	
Access Site Sign:in the water/on shore/bank (visible	e from water)along road (visible from ro	Please return fo	orm to:	
Nearby Local Outfitter:just rentalsrentals including transport of boatrentals and tours		Marcy Colcloug	h higan Planning Commission	
Please list name of outfitter.		185 E. Main St,		
		Benton Harbon		
		269-925-1137 x25		

Access Site Inventories

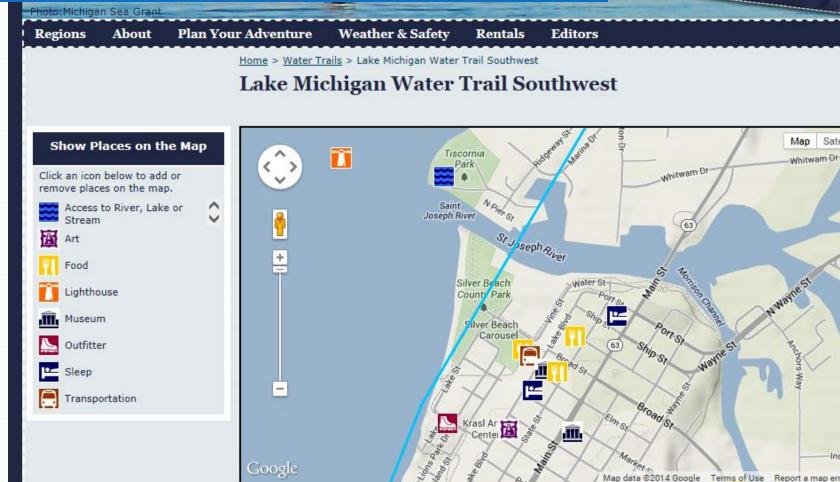
- Over 30 sites
- Need pictures and video
- Need to work
 with site
 owners to
 ensure correct
 information



Amenities

Places to eat, sleep, visit, shop
Rentals (kayaks, canoes, stand up paddle boards)
Transportation Options





Regions About Plan Your Adventure Weather & Safety Rentals Editors

Home > Plan Your Adventure

Click one or more items.
Find My Selections

Plan Your Adventure

Download All Our Locations for Google Earth

What dates are you interested in?				
From		To		
What are you interested in? Type a word, for example swimming or basketball.				
Or, choose attr	action	s or ac	tivities:	



Attractions 6 items selected	Activities
Access to River, Lake or Stream	Alternate Boat Access
Art.	Animal Viewing
<u>Beach</u>	Artist Demonstrations
Birding Sites	Arts & Crafts
▲ Campground	ATV
Food	Bed & Breakfast
Historic Site	Biking
Industrial Tourism Site	Birding
Land Formation	<u>Boating</u>
Lighthouse	Canoe Rental
Maritime History	Canoeing
Museum	Carry-In Boat Access
Natural Area or Preserve	Convenience Dining
	Convenience Shopping
<u>Outfitter</u>	Cross-Country Skiing
Rest Stop	Developed Boat Access
<u> </u>	<u>Dining</u>
Township	Footheashine

Challenges

- Gaps (access 5 miles/camping 10 miles)
- Coordinated Promotion Signage
- Accessibility
- Conflicts (motor boats, swimmers, harbors, etc)
- Parking and bathrooms
- Lake Michigan safety

Keep information updated



Next Steps

- Enhance Existing Sites Work with site owners (local/state government; private)
- Identify and acquire new sites;
- Incorporate overall plan into local recreation plans
- Develop and Coordinate Marketing and Promotion